

National Weather Forecasting Centre India Meteorological Department Ministry of Earth Sciences

Thursday, November 28, 2024 Time of Issue: 0920 hours IST (MORNING)

ALL INDIA WEATHER SUMMARY AND FORECAST BULLETIN Significant Weather Features:

Weather Systems:

- ❖ The Deep Depression over Southwest Bay of Bengal moved northwards with a speed of 2 kmph during past 06 hours and lay centred at 0530 hours IST of today, the 28th November 2024 over the same region near latitude 9.1°N and longitude 82.1°E, about 110 km east-northeast of Trincomalee, 310 km southeast of Nagappattinam, 410 km southeast of Puducherry and 480 km south-southeast of Chennai. It is very likely to move nearly north-northwestwards skirting Sri Lanka coast during next 12 hours. Thereafter, it will continue to move north-northwestwards and cross north Tamil Nadu-Puducherry coasts between Karaikal and Mahabalipuram around morning of 30th November as a deep depression with a wind speed of 50-60 kmph gusting to 70 kmph. There is a possibility of marginal intensification of the deep depression into a Cyclonic Storm with wind speed 65-75kmph gusting to 85 kmph over southwest Bay of Bengal during the evening of 28th November to morning of 29th November 2024.
- ❖ A fresh Western disturbance is seen as a cyclonic circulation over northeast Iran and neighbourhood in lower tropospheric levels.

Forecast & Warnings (upto 7 days):

- ✓ Light to moderate rainfall at a few places accompanied with isolated thunderstorm & lightning very likely over coastal Tamil Nadu & Puducherry Coastal Andhra Pradesh & Yanam & Rayalaseema on 28th November.
- ✓ **Heavy to very heavy rainfall** at isolated places over coastal Tamil Nadu & Puducherry during 28th -30th November and **heavy rainfall** at isolated places over coastal Tamil Nadu & Puducherry on 01st & 02nd December.
- ✓ Heavy to very heavy rainfall at isolated places very likely over Coastal Andhra Pradesh & Yanam during 28th-30th
 November.
- ✓ **Heavy rainfall** at isolated places very likely over Andaman & Nicobar Islands on 30th, Rayalaseema during 28th -30th and Kerala & Mahe during 30th November- 02nd December.
- ✓ Dense fog conditions very likely to prevail during late night/early morning hours in isolated pockets of Himachal Pradesh till 29th; Punjab & Haryana-Chandigarh till 30th and Uttar Pradesh till 01st December morning hours.

Minimum Temperature Forecast:

No large Change in minimum temperatures very likely over East India during next 2 days and fall by 2-3°C during subsequent 2-3 days and No large Change in minimum temperatures very likely over northwest & central India during next 5 days.

Fishermen & Wind Warnings:

- Fishermen are advised not venture into
 - ✓ southwest Bay of Bengal and along & off Sri Lanka & Tamil Nadu coasts till 30th November, 2024.
 - ✓ Adjoining areas of Westcentral Bay of Bengal and along & off south Andhra Pradesh coast during 28th to 30th November 2024.
- Fishermen out at sea are advised to return to coasts immediately.

Weather forecast over Delhi/NCR during 28th Nov. to 30th Nov. 2024

28.11.2024: Mainly clear sky. The predominant surface wind is likely to be from east direction with speed less than 04 kmph during morning hours. Smog/ moderate fog is likely in the morning. The wind speed will increase thereafter becoming less than 06 kmph from southeast direction during afternoon. It will decrease thereafter becoming less than 04 kmph from northeast direction during evening and night. Smog/ shallow fog is likely in the evening/night.

29.11.2024: Mainly clear sky. The predominant surface wind is likely to be from northeast direction with speed less than 04 kmph during morning hours. Smog/ moderate to dense fog is likely in the morning. The wind speed will gradually increase becoming 04-08 kmph from variable direction during afternoon. It will decrease thereafter becoming less than 04 kmph from north direction during evening and night. Smog/ shallow fog is likely in the evening/night.

30.11.2024: Mainly clear sky. The predominant surface wind is likely to be from variable direction with wind speed less than 04 kmph during morning hours. Smog/shallow to moderate fog in the morning. The wind speed will increase thereafter becoming 04-06 kmph from northeast direction during afternoon. It will gradually decrease becoming less than 04 kmph from north direction during evening and night. Smog/ shallow fog is likely in the evening/night.







Main Weather Observations:

- ❖ Rainfall distribution (from 0830 hours IST to 1730 hours IST of yesterday): at many places over Tamil Nadu, Puducherry & Karaikal; at isolated places over Kerala & Mahe, Andaman & Nicobar Islands.
- ❖ Heavy rainfall observed (from 0830 hours IST to 1730 hours IST of yesterday): Nil
- ❖ Significant amount of rainfall (from 0830 hours IST to 1730 hours IST of yesterday) (in cm): Tamil Nadu, Puducherry & Karaikal: Nagapattinam 6, Karaikal 3, Parangipettai, Atiramapattinam 2 each; Andaman & Nicobar Islands: Nancowry 3.
- ❖ **Fog conditions observed** (at 0530 hours IST of today): **Dense fog** reported at isolated pockets of Bihar; **Shallow to Moderate fog** observed at isolated pockets over Uttar Pradesh and Tripura.
- ❖ Visibility reported (at 0530 hours IST of today) (in m): Bihar: Purnea 200, Bhagalpur 500; East Uttar Pradesh: Gorakhpur 500; West Uttar Pradesh: Agra 500; West Madhya Pradesh: Gwalior 500; Tripura: Kailashahar 500.
- ❖ Minimum Temperature Departures (as on 27-11-2024): Minimum temperatures were appreciably above normal (3.1°C to 5.0°C) at isolated places over West Rajasthan and Bihar; above normal (1.6°C to 3.0°C) at a few places over East Rajasthan; at isolated places over Uttar Pradesh, Gujarat State, West Bengal & Sikkim, Coastal Andhra Pradesh & Yanam, Kerala & Mahe and Tamil Nadu, Puducherry & Karaikal. These were appreciably below normal (-5.0°C to -3.1°C) at a few places over Konkan & Goa & Madhya Maharashtra; below normal (-3.0°C to -1.6°C) at most places over Marathwada, Vidarbha; at isolated places over Madhya Pradesh, Odisha, Telangana, Chhattisgarh and near normal over rest parts of the country. Yesterday, the lowest minimum temperature of 6.6°C was reported at Adampur_IAF (Punjab) over the plains of the country. (Fig.4)
- ❖ Maximum Temperature Departures (as on 27-11-2024): Maximum temperatures were appreciably above normal (3.1°C to 5.0°C) at isolated places over Jammu-Kashmir-Ladakh-Gilgit-Baltistan-Muzaffarabad, West Rajasthan, Saurashtra & Kutch; above normal (1.6°C to 3.0°C) at isolated places over Himachal Pradesh, East Rajasthan, Assam & Meghalaya, Arunachal Pradesh. These were appreciably below normal (-5.0°C to -3.1°C) at a few places over Tamil Nadu, Puducherry & Karaikal, Kerala & Mahe; below normal (-1.6°C to -3.0°C) at a few places over Madhya Maharashtra, Marathwada, South Interior Karnataka, Telangana; at isolated places over Rayalaseema, West Madhya Pradesh, Bihar, Sub-Himalayan West Bengal & Sikkim and near normal over rest parts of the country. Yesterday, the highest maximum temperature of 35.4°C was reported at Bhuj-Rudramata (Saurashtra & Kutch) over the country. (Fig. 2)





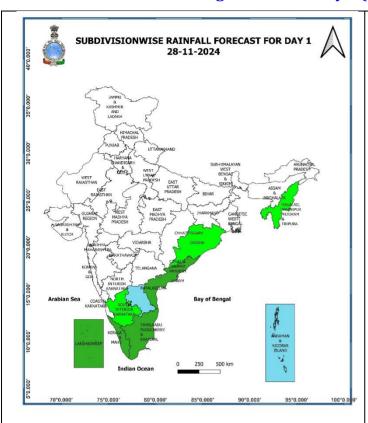
Meteorological Analysis (Based on 0530 hours IST)

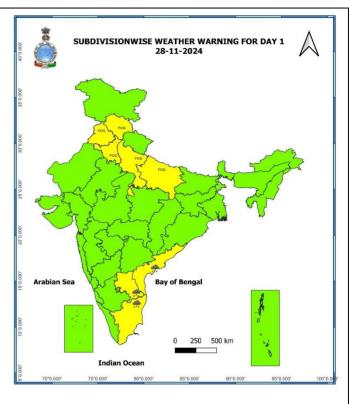
- ❖ The **Deep Depression** over Southwest Bay of Bengal moved northwards with a speed of 2 kmph during past 06 hours and lay centred at 0530 hours IST of today, the 28th November 2024 over the same region near latitude 9.1°N and longitude 82.1°E, about 110 km east-northeast of Trincomalee, 310 km southeast of Nagappattinam, 410 km southeast of Puducherry and 480 km south-southeast of Chennai. It is very likely to move nearly north-northwestwards skirting Sri Lanka coast during next 12 hours. Thereafter, it will continue to move north-northwestwards and cross north Tamil Nadu-Puducherry coasts between Karaikal and Mahabalipuram around morning of 30th November as a deep depression with a wind speed of 50-60 kmph gusting to 70 kmph. There is a possibility of marginal intensification of the deep depression into a Cyclonic Storm with wind speed 65-75kmph gusting to 85 kmph over southwest Bay of Bengal during the evening of 28th November to morning of 29th November 2024.
- ❖ The **Western disturbance** as a cyclonic circulation over northeast Iran and neighbourhood between 3.1 & 4.5 km above mean sea level persists.
- ❖ **Jet Stream** Winds of the order upto 140 knots at 12.6 km above mean sea level continue to prevail over Northeast India.





Weather Forecast & Warnings for next 7 days (Upto 0830 hours IST of 05th December, 2024)



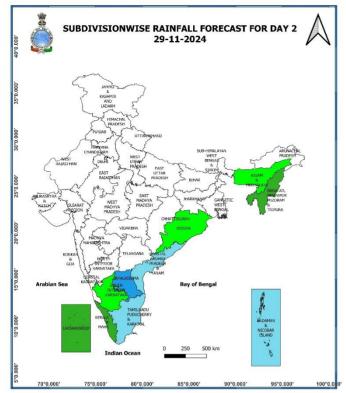


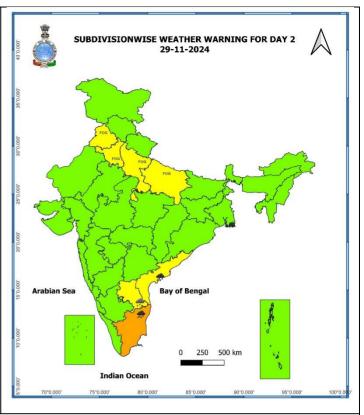
28 November (Day 1):

- ❖ Heavy rainfall (≥ 7 cm) at isolated places over Tamil Nadu, Puducherry & Karaikal, Coastal Andhra Pradesh & Yanam and Rayalaseema.
- ❖ **Dense fog** very likely in isolated pockets of Himachal Pradesh, Punjab, Haryana-Chandigarh-Delhi and Uttar Pradesh in night/morning hours.
- Thunderstorm accompanied with lightning very likely at isolated places over Tamil Nadu, Puducherry & Karaikal, Coastal Andhra Pradesh & Yanam, Rayalaseema.
- ❖ Gale wind speed reaching 60-70 kmph gusting to 80 kmph is likely over southwest Bay of Bengal and along & off Sri Lanka coasts. Squally wind speed reaching 55-65 kmph gusting to 75 kmph is likely to prevail over westcentral Bay of Bengal and along & off Tamil Nadu-Puducherry and south Andhra Pradesh coasts. Fishermen are advised not to venture into these areas.









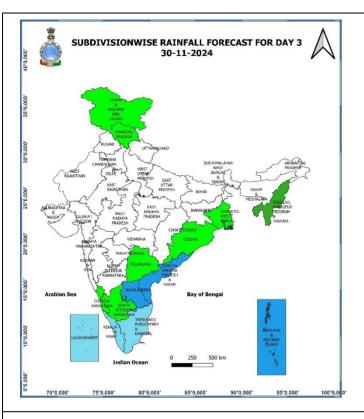
29 November (Day 2):

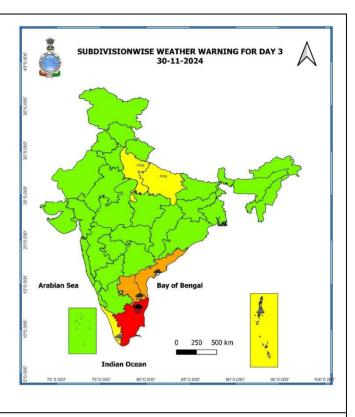
- ❖ Heavy to very Heavy rainfall (≥ 12 cm) likely at isolated places over Tamil Nadu, Puducherry & Karaikal, Coastal Andhra Pradesh & Yanam; Heavy rainfall (≥ 7 cm) at isolated places over Rayalaseema.
- ❖ **Dense fog** very likely in isolated pockets of Punjab, Haryana-Chandigarh-Delhi and Uttar Pradesh in night/morning hours.
- ❖ Thunderstorm accompanied with lightning likely at isolated places over Nagaland, Manipur, Mizoram & Tripura.

Gale wind speed reaching 60-70 kmph gusting to 80 kmph is likely over southwest Bay of Bengal and along & off Sri Lanka coasts. **Squally wind speed reaching 55-65 kmph gusting to 75 kmph** is likely to prevail over westcentral Bay of Bengal and along & off Tamil Nadu-Puducherry and south Andhra Pradesh coasts. Fishermen are advised not to venture into these areas.







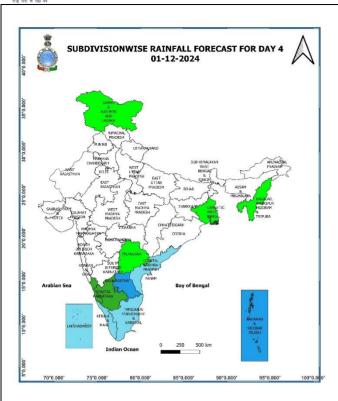


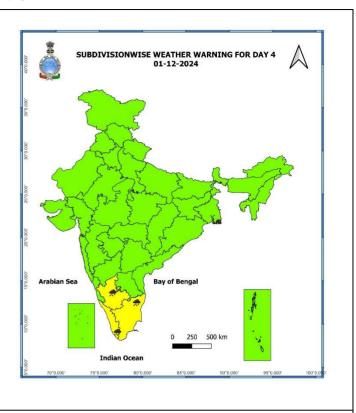
30 November (Day 3):

- ❖ Heavy to very Heavy rainfall (≥ 12 cm) with extremely falls very likely at isolated places over Tamil Nadu, Puducherry & Karaikal, Heavy to very Heavy rainfall (≥ 12 cm) very likely at isolated places over Coastal Andhra Pradesh & Yanam; Heavy rainfall (≥ 7 cm) at isolated places over Andaman & Nicobar Islands, Kerala & Mahe, Rayalaseema.
- Dense fog likely in isolated pockets of Uttar Pradesh in night/morning hours.
- ❖ Thunderstorm accompanied with lightning likely at isolated places over Nagaland, Manipur, Mizoram & Tripura.
- ❖ Squally wind speed reaching 55-65 kmph gusting to 75 kmph is likely to prevail over southwest Bay of Bengal, along & off Tamil Nadu- Puducherry and south Andhra Pradesh coasts. Fishermen are advised not to venture into these areas.



National Weather Forecasting Centre India Meteorological Department Ministry of Earth Sciences





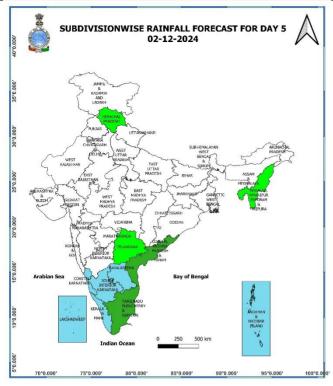
01 December (Day 4):

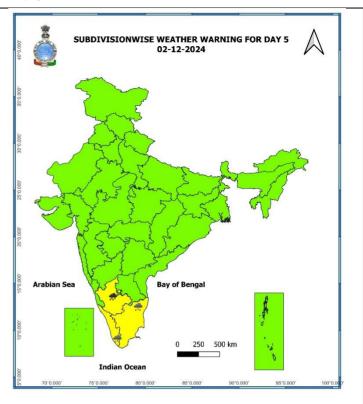
❖ Heavy to very Heavy rainfall (≥ 12 cm) very likely at isolated places over Tamil Nadu, Puducherry & Karaikal, South Interior Karnataka, Kerala & Mahe.





National Weather Forecasting Centre India Meteorological Department Ministry of Earth Sciences



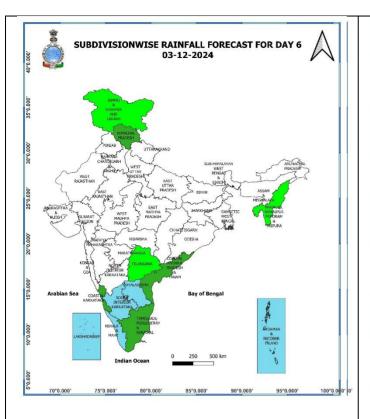


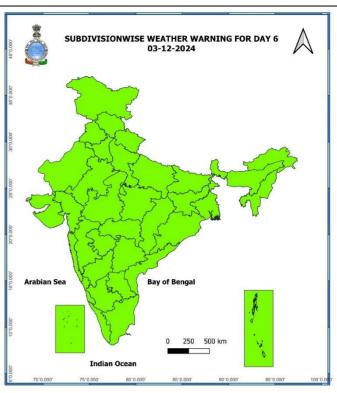
02 December (Day 5):

♦ Heavy rainfall (≥ 7 cm) likely at isolated places over South Interior Karnataka, Tamil Nadu, Puducherry & Karaikal and Kerala & Mahe.



National Weather Forecasting Centre India Meteorological Department Ministry of Earth Sciences



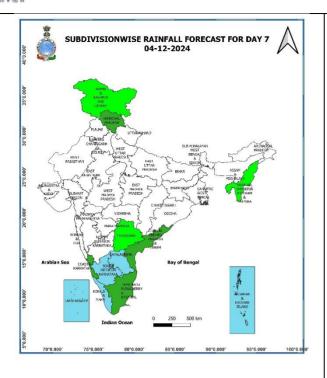


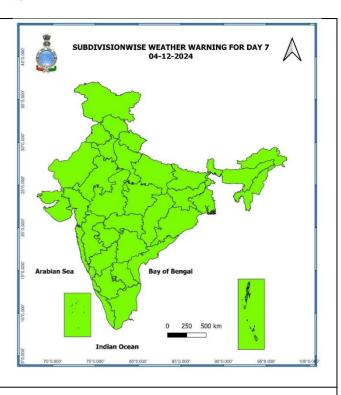
03 December (Day 6):

❖ No Warning.



National Weather Forecasting Centre India Meteorological Department Ministry of Earth Sciences





04 December (Day 7):

❖ No Warning.

Weather Outlook for subsequent 3 days (During 05th December - 07th December, 2024)

- ❖ Isolated to Scattered to light to moderate rainfall likely over some parts of south peninsular India and light rainfall over Jammu-Kashmir-Ladakh-Gilgit-Baltistan-Muzaffarabad.
- ❖ Mainly dry weather will prevail over rest parts of country.
- Action may be taken based on ORANGE AND RED COLOUR warnings.
- Vulnerable regions likely urban and hilly areas action may be initiated for heavy rainfall warning.
- As the lead period increases forecast accuracy decreases.



National Weather Forecasting Centre India Meteorological Department Ministry of Earth Sciences

Impact & Action Suggested due to

- ✓ **Isolated heavy to very heavy rainfall** over Coastal Andhra Pradesh & Yanam, Tamil Nadu, Puducherry & Karaikal during 29th November 01st December.
- ✓ **Low to Moderate flash flood risk** likely over Tamil Nadu, Puducherry & Karaikal & Rayalaseema on 28th a7 29th November. (ANNEXURE I)

A. Impact Expected

- ❖ Localized Flooding of roads, water logging in low lying areas and closure of underpasses mainly in urban areas of the above region.
- Occasional reduction in visibility due to heavy rainfall.
- ❖ Disruption of traffic in major cities due to water logging in roads leading to increased travel time.
- Minor damage to kutcha roads.
- Possibilities of damage to vulnerable structure.
- ❖ Localized Landslides/Mudslides
- ❖ Damage to horticulture and standing crops in some areas due to inundation.
- ❖ It may lead to riverine flooding in some river catchments (for riverine flooding please visit Web page of CWC).

B. Action Suggested

- ❖ Check for traffic congestion on your route before leaving for your destination.
- ❖ Follow any traffic advisories that are issued in this regard.
- ❖ Avoid going to areas that face the water logging problems often.
- ❖ Avoid staying in vulnerable structure.

Impact expected due to dense/very dense fog in the late night/morning hours

- Transport and Aviation:
 - May affect some airports, highways and railway routes in the areas of met-sub-division.
 - Difficult driving conditions with slower journey times.
 - Unless taken precautionary measures, it may lead to some road traffic collisions.
- ❖ Power Sector:
 - Chances of Tripping of Power lines in the very dense fog routes.
- ❖ Human Health:
 - Lung related health impacts: Dense fog contains particulate matter and other pollutants and in case exposed it gets lodged in the lungs, clogging them and decreasing their functional capacity which increases episodes of wheezing, coughing and shortness of breath.
 - Impact on people having asthma bronchitis: Long time exposure to dense fog may cause respiratory problem for people having asthma bronchitis and other lung related health problems.
 - Eye Irritation: Dense fog contains pollutions of various types and these Pollutants in the air if exposed may tend to irritate the membranes of the eye causing various infections leading to redness or swelling of the eye.

Action suggested:

- Transport and Aviation:
 - Be careful while driving or outing through any transport.
 - Use fog lights during driving.
 - Be in touch with airlines, railways and state transport for schedule of your journey.
- ❖ Power Sector:
 - To keep ready Maintenance Team
 - Human Health: To avoid outing until unless emergency and to cover the face.





Agromet advisories for Heavy Rainfall likely over Tamil Nadu, Kerala and Coastal Andhra Pradesh:

- ➤ In **Tamil Nadu**, drain out excess water from rice, sugarcane, cotton, turmeric, vegetables and other standing crop fields; coconut and banana orchards. Undertake propping in sugarcane. Provide mechanical support to banana plants to prevent lodging.
- ➤ In **Andhra Pradesh**, harvest the matured rice immediately and keep the harvested produce in safer places or cover the produce with tarpaulin sheets in the fields. Provide adequate drainage facilities for removal of excess water from rice nurseries, vegetables, standing crop fields and fruit orchards. Provide mechanical support to horticultural crops and staking to vegetables.

Livestock and Fishery

- ➤ Keep the animals inside the shed during heavy rainfall and provide balanced feed.
- > Store the feed and fodder at safer place to avoid spoilage from rainfall.
- ➤ Hang gunny bags all around poultry sheds.
- ➤ Construct an outlet with proper netting around the pond to drain out excess rain water, thereby preventing fishes/fingerlings from escaping in case of overflowing.
- > Check and repair dykes around the ponds to avoid entry of runoff water from catchment area.

Flash Flood Guidance: ANNEXURE I

24 hours Outlook for the Flash Flood Risk (FFR) till 0530 IST of 29-11-2024:

Low flash flood risk likely over few watersheds & neighbourhoods of following Met Sub-divisions during next 24 hours.

Rayalaseema - Chittoor district.

Tamil Nadu - Pudu & Karaikal - Chennai,
Kanchipuram and Tiruvallur districts.

Surface runoff/ Inundation may occur at some fully saturated soils & low-lying areas over Area of Concern as shown in map due to expected rainfall occurrence in next 24 hours.

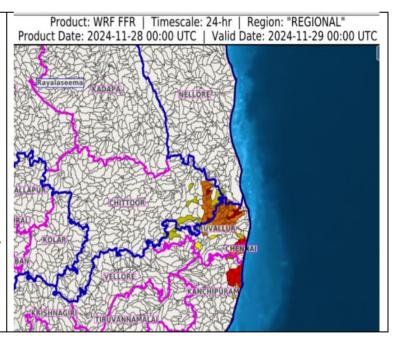
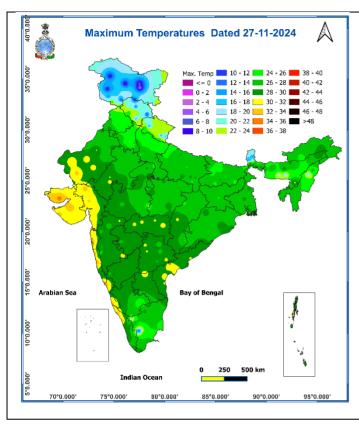




Fig. 1: Maximum Temperatures

Fig. 2: Departure of Maximum Temperatures



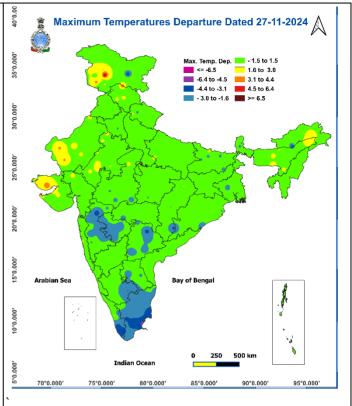


Fig. 3: Minimum Temperatures

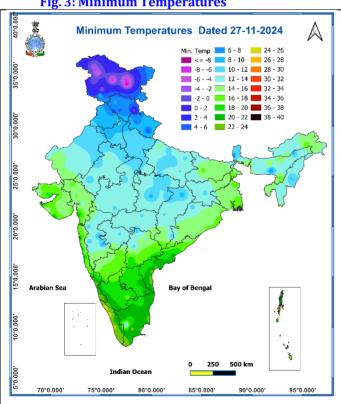


Fig. 4: Departure of Minimum Temperatures

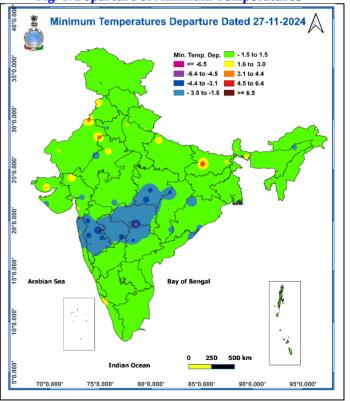
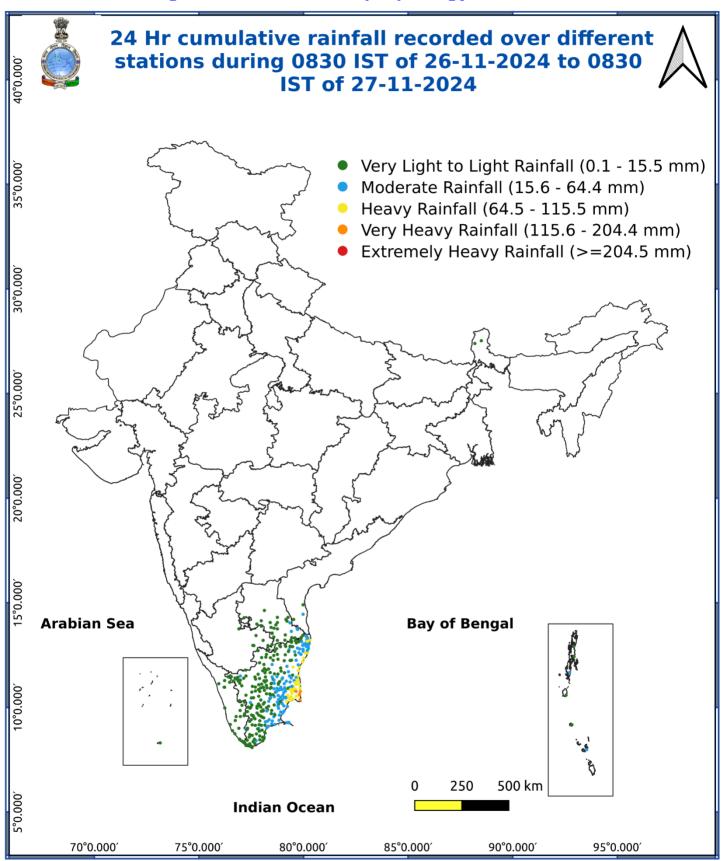






Fig. 5: Accumulated Rainfall (mm) during past 24 hours



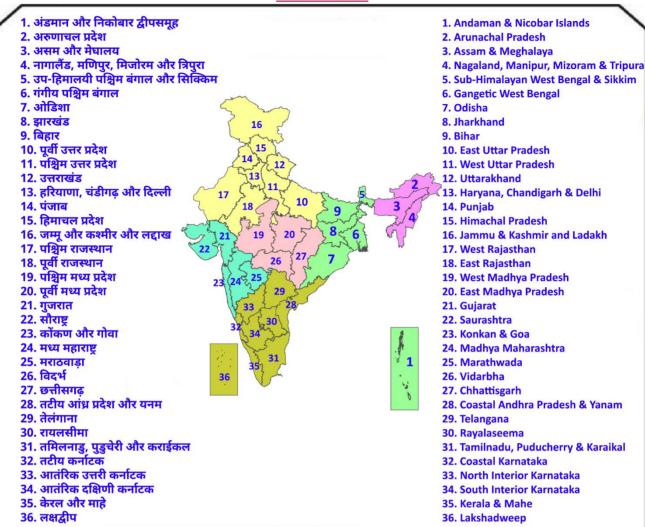
Dust Raising Winds

राष्ट्रीय मौसम पूर्वानुमान केन्द्र भारत मौसम विज्ञान विभाग पृथ्वी विज्ञान मंत्रालय



National Weather Forecasting Centre India Meteorological Department **Ministry of Earth Sciences**

LEGENDS



SPATIAL DISTRIBUTION (% of Stations reporting)

% Stations	Category		% Stations	Category		
76-100	Widespread (WS/Most Places)		26-50	Scattered (SCT/A Few Places)		
51-75	Fairly Widespread (FWS/Many Places)		1-25	Isolated (ISOL)		
Fog		Heavy Snow	Cold Wave		COLOUR CODED WARNING	
		•			No Warning (No Action)	
🛖 Heavy Rain		Dust Storm 😩			Watch (Be Aware)	
P Very Heavy Rain		+ Heat Wave	Ground Frost		Alert (Be Prepared To Take Action)	
Extremely Heavy Rain		+ Warm Night			Warning (Take Action)	
		+ Hot Day			Proba	bilistic Forecast
Thunder & Lightning		T Hot Day			Terms	Probability of Occurrence (%
Hailstorn	n	P Hot & Humid	Hot & Humid		Unlikely Likely	< 25 25 - 50
					Very Likely	50 - 75

Most Likely

> 75

Strong Surface Winds





	DEFINITION/CRITERIA
	Heavy: 64.5 to 115.5 mm/cm *
Rain/ Snow *	Very Heavy: 115.6 to 204.4 mm/cm* Extremely Heavy: > 204.4 mm/cm *
	When maximum temperature of a station reaches ≥40° C for plains and ≥30° C for hilly regions
	(a) Based on Departure from normal
	Heat Wave: Maximum Temperature Departure from normal 4.5° C to 6.4° C.
Heat Wave	Severe Heat Wave: Maximum Temperature Departure from normal ≥6.5° C
	(b). Based on Actual maximum temperature Heat Wave: When actual maximum temperature ≥45°C.
	Severe Heat Wave: When actual maximum temperature ≥47°C
	(c). Criteria for heat wave for coastal stations When maximum temperature departure is >4.5°C from normal. Heat Wave may be described provided maximum temperature ≥37°C
	When maximum temperature remains 40°C
Warm Night	Warm Night: When minimum temperature departure 4.5 °C to 6.4 °C.
	Severe Warm Night: When minimum temperature departure >6.4 °C.
	When minimum temperature of a station ≤10°C for plains and ≤0°C for hilly regions. (a). Based on departure
Cold Wave	Cold Wave: Minimum Temperature Departure from normal -4.5 °C to -6.4 °C.
	Severe Cold Wave: Minimum Temperature Departure from normal ≤ -6.5 °C
Cold Wave	(b) Based on actual Minimum Temperature (for Plains only)
	Cold Wave: When Minimum Temperature is ≤ 4.0 °C
	Severe Cold Wave: When Minimum Temperature is ≤ 2.0 °C
	(c) For Coastal Stations When Minimum Temperature departure is ≤-4.5 °C & actual Minimum Temperature is ≤ 15 °C
0-14 P	When minimum temperature of a station ≤10°C for plains and ≤0°C for hilly regions
	Based on departure
Cold Day	Cold Day: Maximum Temperature Departure from normal -4.5 °C to -6.4 °C.
	Severe Cold Day: Maximum Temperature Departure from normal ≤ -6.5 °C
	Phenomenon of small droplets suspended in air and the horizontal visibility < 1km
Fog	Moderate Fog: When the visibility between 500-200 metres Dense Fog: when the visibility between 50-200 metres
	Very Dense Fog: when the visibility < 50 metres
hunderstorm	Sudden electrical discharges manifested by a flash of light (Lightning) and a sharp rumbling sound (thunder)
Dust/Sand Storm	An ensemble of particles of dust or sand energetically lifted to great heights by a strong and turbulent wind.
Frost	Ice deposits on ground
	Air temperature ≤4°C (over Plains)
	A strong wind that rises suddenly, lasts for atleast 1 minute.
Squall	Moderate: Wind speed 52-61 kmph
	Severe: Wind speed 62-87 kmph Very Severe: Wind speed >87 kmph
	Effect of various waves in the sea over specific area
Sea State	Rough to very rough: Wind speed 41-62 kmph (22-33 knots) & Wave height 2.5-6 metre High to very high: Wind speed 63-117 kmph (34-63 knots) & Wave height 6-14 metre
	Phenomenal: Wind speed >117 kmph (>63 knots) & Wave height >14 metre
	Cualania Charma Mind and CO 07 Imagh (OA 47 Imagh)
	Cyclonic Storm: Wind speed 62-87 kmph (34-47 knots) Severe Cyclonic Storm: Wind speed 88-117 kmph (48-63 knots)
	Very Severe Cyclonic Storm: Wind speed 88-117 kmph (48-63 knots) Very Severe Cyclonic Storm: Wind speed 118-165 kmph (64 - 89 knots)
Cyclone	very Severe Cyclonic Storm. Wind speed 116-165 kmph (64 - 69 knots)
Cyclone	Extremely Severe Cyclonic Storm: Wind speed 116-165 kmph (64 - 89 knots)